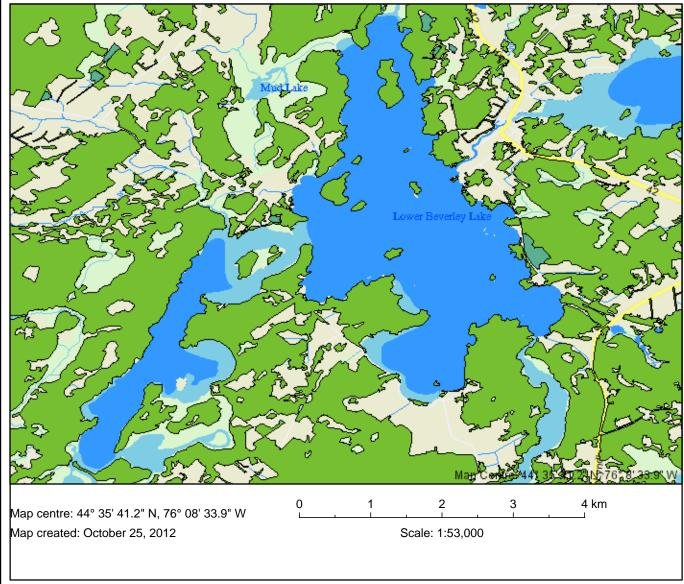
LBL wooded areas map



This map should not be relied on as a precise indicator of routes or locations, nor as a guide to navigation. The Ontario Ministry of Natural Resources (OMNR) shall not be liable in any way for the use of, or reliance upon, this map or any information on this map. This map was produced automatically by the

LIO Make a Map Website, a Ministry of Natural Resources website.

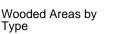
Ontario © Queen's Printer for Ontario, 2010



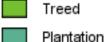
For GTA 1993 and 1999 singery: Source: Made provided by Orland Ministry of Natural Resources Copyright: Datames Limited All Rights Reserved
For GTA 2002 imagery: Source: Source Wade provided by Orland Ministry of Natural Resources Copyright: D. Barnes: Limited All Rights Reserved
For GTA 2002 imagery: Source: Data provided by Total Orland Ministry of Natural Resources Copyright: Datames Limited All Rights Reserved
For GTA 2005 imagery: Source: Data provided through Copyright: All Resources Copyright: First Base Solutions inc. All Rights Reserved
For SWOOD 2006 imagery: Source Data provided by Orland Ministry of Natural Resources Copyright: First Base Solutions inc. All Rights Reserved







Legend





Wooded Areas



Freeways

Type



Highways



Arterial Roads



Collector Roads



Local Roads



Wetlands



Rivers and Streams



Lakes and Ponds 20K



Province

For 3000D-79 souther Load provided by Orliand Institute of Variation Recognition (Institute of Variation Recognition Recognition (Institute of Variation Recognition Recogniti